

Field Campaign Guidelines

N Hickmon

Revision 9

April 2025



DISCLAIMER

This report was prepared as an account of work sponsored by the U.S. Government. Neither the United States nor any agency thereof, nor any of their employees, makes any warranty, express or implied, or assumes any legal liability or responsibility for the accuracy, completeness, or usefulness of any information, apparatus, product, or process disclosed, or represents that its use would not infringe privately owned rights. Reference herein to any specific commercial product, process, or service by trade name, trademark, manufacturer, or otherwise, does not necessarily constitute or imply its endorsement, recommendation, or favoring by the U.S. Government or any agency thereof. The views and opinions of authors expressed herein do not necessarily state or reflect those of the U.S. Government or any agency thereof.

Field Campaign Guidelines

N Hickmon, Argonne National Laboratory

Revision 9

April 2025

How to cite this document:

Hickmon, N. 2025. Field Campaign Guidelines. U.S. Department of Energy, Atmospheric Radiation Measurement User Facility, Richland, Washington. DOE/SC-ARM-14-032.

Work supported by the U.S. Department of Energy, Office of Science, Office of Biological and Environmental Research

Acronyms and Abbreviations

AAF ARM Aerial Facility
AFC ARM Field Campaign
AMF ARM Mobile Facility

ADO Associate Director for Operations
ARM Atmospheric Radiation Measurement

ASR Atmospheric System Research

BER DOE Office of Biological and Environmental Research

BNF Bankhead National Forest
COA Certificate of Authorization
DOE U.S. Department of Energy

Co-I co-investigator

EESSD Earth and Environmental Systems Sciences Division

EMSL Environmental Molecular Sciences Laboratory

ENA Eastern North Atlantic

FAA Federal Aviation Administration

FICUS Facilities Integrating Collaborations for User Science

IMB Infrastructure Management Board

IOP intensive operational period

NSA North Slope of Alaska

OLI Oliktok Point

PI principal investigator
SGP Southern Great Plains
TBS tethered balloon system
UAS uncrewed aerial systems
UAV uncrewed aerial vehicle

USDA United States Department of Agriculture

USFS United States Forest Service

VAP value-added product

Definitions

ARM – Atmospheric Radiation Measurement (ARM) is a U.S. Department of Energy scientific user facility (http://www.arm.gov), also known as the ARM User Facility.

ARM User Facility – The integrated infrastructure and system of instruments, network, and data system components associated with ARM sites.

ASR – The Atmospheric System Research program was formed from the merger of the former ARM science program and the Atmospheric Science Program. Through a strong collaboration with ASR, ARM seeks scientific input from both ASR and the broader research community to ensure that it is responsive to the community's observational needs.

Collaborating Program – A program joining with ARM to pursue a specific set of objectives by providing resources and participating in active planning and executing of an ARM field campaign.

Cooperating Program – A program or agency supporting a specific ARM field campaign, for which ARM provides the resources.

External Data – Data that do not originate from within ARM; data may have been observed at ARM facilities, but processing and quality control were performed by another program or agency and captured by ARM through the ARM Data Center. Typically, ARM would not add additional data quality efforts to data already quality controlled by another agency or program.

ARM Field Campaign –A scheduled, collaborative field effort in which individual researchers or an outside agency or program cooperates with ARM to acquire a data set to meet a defined research or science need. Field campaigns have previously been called intensive operational periods.

ARM Field Campaign Request – The request submitted to ARM, by a principal investigator, describing the proposed field campaign activities for consideration. ARM management uses information submitted via the form to review and determine the disposition of the request to use the facility. The request form can be accessed at (https://www.arm.gov/research/campaign-proposal).

Facility code – Sub-site designation for fixed-site extended facilities (i.e., E32, E42), mobile facility supplemental sites (i.e., S1, S2), and aircraft (i.e., F1, U1).

Intensive Operational Period – A period within a field campaign designated for intensive focus on instrument operation, additional instrumentation or asset operation, and/or distinction between multi-observatory operations.

Metadata – Described as "information or data about the data." Typically refers to information about primary data, which are usually numerical, or information describing aspects of the primary data. Such information could include instrument site information, environmental conditions under which data were acquired, and any other data needed to understand the primary data.

Near-Real Time – When referred to in textual references, this term is considered to be "with a few hours' delay."

Observatory – set of infrastructure designed to conduct measurement activities with ARM instrumentation and collaborative efforts. Observatories: AAF, AMF1, AMF2, AMF3, ENA, NSA, SGP, OSC (designation for activities not associated with another observatory).

Preliminary Data – Data that have not necessarily been subjected to review, quality control, and/or documentation by a responsible investigator. Preliminary data are not considered publishable without the coordination and concurrence of the responsible investigator. Generally applicable only to field campaign efforts for which data from sources beyond routine ARM data are being acquired.

Quality-Assured Data – Typically, the final form of data to be submitted to the ARM Data Center. This includes datastream description documentation, fully calibrated data expressed in commonly used geophysical units, quality-flagged data files, and all ancillary data (metadata) needed to make the datastream understandable to a future user.

Site – a selected location, designated with a site code, where an observatory or ARM activity occurs. Examples: OLI, NSA, MOS, ENA, SGP.

Contents

Acr	onym	s and Abbreviations	iii
Def	initio	ns	iv
1.0	Purpose		1
2.0	Field Campaign Process		1
	2.1 Types of Field Campaign Proposals.2.2 Proposal Process Details.		1
			2
	2.3	Scientific Reviews and Associated Criteria	3
3.0	Planning and Execution		5
	3.1	Principal Investigator Roles and Responsibilities	5
	3.2	ARM Planning Activities and Responsibilities	6
	3.3	Data Responsibilities	6
		3.3.1 General Guidelines for Field Campaign Data	6
		3.3.2 Data Processing and Handling	7
		3.3.3 Data Submission	7
		3.3.4 Acknowledgments	8
App	endix	A – Roles and Responsibilities	A.1
App	endix	B – Annual ARM Facility Field Campaign Proposal and Implementation Schedule	B.1
App	endix	C – Request for Proposal Formats	C.1
App	endix	z D – Links	D.1
App		E – Guidance for BER-funded Investigators Interested in Conducting Field Research in Bankhead National Forest (BNF) and/or at ARM-Managed Locations in/around the BNF	E.1
		Figures	
1	_	showing the location of the ARM BNF site	
2	Aeria	l photo showing ARM BNF instrumentation sites.	E.2
3	Decis	sion flowchart for ARM field campaign (AFC) submission and timelines.	E.3
4	AFC	standard timeline workflow.	E.5

1.0 Purpose

This document provides guidelines for the Atmospheric Radiation Measurement (ARM) User Facility for submitting, selecting, planning, executing, and closing out field campaigns. Important detailed information regarding these ARM field campaigns is provided in appendices to this document.

- Appendix A Roles and Responsibilities
- Appendix B Annual ARM Facility Field Campaign Proposal and Implementation Schedule
- Appendix C Request for Proposal Formats
- Appendix D Links
- Appendix E Guidance for BER-funded Investigators Interested in Conducting Field Research in the Bankhead National Forest (BNF) and/or at ARM-Managed Locations in/around the BNF.

2.0 Field Campaign Process

Proposals for a field campaign can originate with any scientist. Proposed campaigns should focus on research that addresses the <u>ARM Mission</u> of improving the understanding and representation of clouds and aerosols in earth system models, as well as their interactions and coupling with the Earth's surface. Priority will be given to proposals that 1) make comprehensive use of ARM facilities, 2) focus on strategic goals of the U.S. Department of Energy (DOE) Office of Biological and Environmental Research (BER), and 3) have the ability to improve regional or global earth system models. Proposals that coordinate with other BER community capabilities, such as the Environmental Molecular Sciences Laboratory (EMSL), AmeriFlux Network, and Next-Generation Ecosystem Experiments in the Arctic and Tropics, are encouraged.

2.1 Types of Field Campaign Proposals

- Annual Facility Call Deployment of an ARM Mobile Facility (AMF), ARM Aerial Facility
 (AAF), or complex campaigns at a fixed ARM site. Facility calls are accepted and reviewed once
 annually by the ARM Science Board.
- Small Campaigns Deployment of guest instruments at an ARM observatory; deployment of ARM instruments away from ARM observatories; or special operations, such as enhanced radiosonde launch schedules; special instrument scanning strategies at a fixed site or mobile facility; or specific, targeted add-ons to larger, previously approved AMF campaigns. Proposals for small campaigns are accepted any time and reviewed quarterly by the ARM Infrastructure Management Board and DOE.
- **Tethered Balloon System (TBS) Deployments** In a typical year, ARM expects to conduct approximately six to eight TBS missions, with each mission lasting two weeks.
- Facilities Integrating collaborations for User Science (FICUS) Joint proposals with EMSL through the FICUS solicitation. See https://www.emsl.pnnl.gov/proposals/type/ficus-program for more information on FICUS.

2.2 Proposal Process Details

Appendix B defines the timeline and process for each type of field campaign.

A detailed description of the field campaign proposal process follows:

- Proposals, as received through the ARM website and communicated to the Infrastructure Management Board (IMB) An initial review of the preproposal and any additional information request to the principal investigators (PIs) will normally be communicated within four weeks. The communication can include a request for clarifying information, request for an abbreviated or a full proposal, and/or information regarding the review timeline. The following criteria are used in a review of the preproposal to evaluate the use of the facility, potential collaborations, costs, and logistics:
 - Level 1
 - Cost to ARM is less than \$25K
 - IMB review/approval will be quarterly (i.e., January, April, July, and October)
 - No abbreviated or full proposal is required
 - o Campaign start date will be at least 30 days after approval month
 - Level 2
 - Ocost to ARM is \$25K to \$100K
 - o IMB review and a scientific peer review will be quarterly (i.e., January, April, July, and October)
 - Abbreviated proposal may be required
 - o Campaign start date will be at least 60 days after approval month
 - Level 3
 - Cost to ARM is \$101K to \$300K
 - Scientific peer review and/or select ARM Science Board member review will occur semi-annually (i.e., April and October)
 - Abbreviated proposal will be required
 - Campaign start date will be at least 90 days after approval
 - Level 4
 - Deployment of an AMF, AAF, or large fixed-site campaign with costs exceeding \$300K will be considered annually during the "annual facility call"
 - IMB logistics and feasibility review will be conducted
 - ARM Science Board review will be conducted
 - Full proposal is required
 - Reviews will be conducted annually.

• Additional Notes:

- For proposals seeking to add instruments or measurements to previously approved large AMF, AAF, UAS, or fixed-site campaigns, a preproposal submission date will be established. Additional requests will follow the regular proposal timeline above with the estimated cost and timeline of 30, 60, or 90 days post approval month. Once a final submission date has been established, add-on requests to the proposal will no longer be accepted.
- Outside of AMF1/AMF2/AAF supported activities, it is unlikely that an additional Level 4 campaign could be supported in a given year.
- For requests at Level 2 or higher, the scientist may be invited to submit a "full proposal" or an "abbreviated proposal." (See Appendix C for full and abbreviated proposal formats.) Invited proposals are delivered to the ARM field campaign administrator, who will initiate the review process. For full proposals, the review process has two primary dimensions. First, the IMB and observatory managers analyze the field campaign to refine and communicate costs, logistics (e.g., local, national, international), schedule, and other impacts associated with the implementation. Second, the full proposal is transmitted for scientific peer review by ad hoc peer reviewers or a subset of the Science Board. The ARM field campaign administrator facilitates these communications and records and tracks all proposals and related information.
- For Level 2 proposals that are directly tied to a DOE research funding opportunity announcement (such as proposals to Atmospheric System Research or the DOE Early Career Research Program), ARM may choose to use the scientific peer review conducted by the research program rather than requesting an abbreviated proposal and conducting a separate scientific review.
- FICUS proposals will follow the timelines and review process set by the FICUS solicitation.
- The Science Board, which is an independent panel established by DOE to review proposals for use of ARM, provides scientific peer reviews for each Level 4 proposal, and may also be asked to review Level 3 proposals, depending on cost/complexity.

2.3 Scientific Reviews and Associated Criteria

An important consideration for any ARM campaign is how well the proposed field campaign facilitates discovery-based research relevant to the mission of the DOE BER Earth and Environmental Systems Sciences Division (EESSD). The EESSD Strategic Plan is located here.

For Level 2 and above proposals, DOE program management uses the scientific peer reviews and logistical reviews from the ARM IMB and/or other infrastructure staff, along with DOE programmatic considerations, to make final decisions.

For approved field campaigns, the proposing scientist develops an abstract for public distribution. For some field campaigns (including all Level 3 and 4 campaigns), the proposing scientist will also develop a science plan. For most small (Level 1 and 2) field campaigns, no science plan is required. There are exceptions, however, depending on the scope, cost, or complexity of the proposed work. Approved field campaigns and experiments are planned, tracked, and implemented by ARM.

_

¹ https://www.arm.gov/about/management-structure/science-board

The following criteria are used for the scientific review of Level 2 and above proposals:

- Scientific and/or technical merit of the project, including the likelihood that the research will lead to new discoveries or fundamental advances within its field or have substantial impact on progress in that field or other scientific fields.
 - What is the scientific innovation of the proposed campaign and associated research plan?
 - What is the likelihood of achieving valuable results?
 - How might the results of the proposed campaign have a substantial impact on relevant scientific fields of research?
- Appropriateness of the proposed method or approach.
 - Are the proposed location, measurements, and experimental design likely to meet the scientific objectives?
 - Is the connection between the proposed measurements and the scientific objectives clearly described?
 - How logical and feasible are the research approaches?
 - Does the Data Management Plan clearly describe how any data products developed by the principal investigator or produced by guest instruments will be submitted to the ARM Data Center?
- Competency of applicant's personnel and adequacy of proposed resources.
 - What is the past performance and potential of the PI?
 - How well qualified is the research team to provide scientific guidance to ARM for the campaign deployment and to carry out the proposed research?
 - Are roles of co-investigators or steering committee members clearly described?
- Reasonableness and appropriateness of the requested ARM resources for the proposed activity. (Reviewers may be asked to comment separately on major resources requested.)
 - Does the proposed campaign take advantage of ARM's unique facilities and capabilities?
 - Are requests for deployment of ARM instrumentation beyond the core mobile facility instruments appropriate and clearly justified scientifically? Are they critical to the scientific objectives of the campaign?
 - Are requests for guest instrument support appropriate and clearly justified scientifically?
- Relevance of the proposed research to the DOE Office of Biological and Environmental Research (BER) mission.
 - Does the proposal clearly describe the relevance of the proposed activities to DOE BER, including relevance to ARM and/or to other science programs within BER?
 - Does the proposed deployment address relevant BER/EESSD science questions?
 - Does the proposal indicate how the proposed measurements could contribute to the improvement of regional or global Earth system models?

3.0 Planning and Execution

Planning, executing, and reporting of an ARM field campaign are processes that require active tracking. The following sections delineate field campaign responsibilities and the required documentation.

3.1 Principal Investigator Roles and Responsibilities

Once a field campaign is accepted, lead PIs will be expected to complete the actions described below.

- 1. **Abstract** An abstract for all approved ARM field campaigns is required shortly after approval. The abstract will appear on an individual ARM field campaign web page.
- 2. Science Plan A science plan is prepared by the lead scientist within 90 days after DOE's notification of campaign approval for Level 4 campaigns (e.g., AMF and AAF deployments) and within 30 days for smaller campaigns (i.e., Levels 2 and 3) when applicable. The science plan will define co-investigator roles and expected participation in the campaign. The science plan will define relationships and collaborations including ARM instrumentation, visiting instruments, aerial measurements, aerosol science and engineering, radar science and engineering, and modeling science areas. The science plan also will include a measurement priority list to confirm critical measurements proposed. ARM will make the science plan publicly available on the individual ARM field campaign web page. The science plan can consist primarily of material from the project description section of the ARM field campaign proposal, if desired, but it should be updated to address any changes to the project resulting from the science and/or logistical reviews.
- 3. **Availability** Lead scientists will participate in campaign planning by providing scientific guidance and input requested by the ARM observatory manager or ARM technical director to guide ARM operations.
- 4. UAS and TBS Aviation Safety Plan Lead scientists, or their delegate, will prepare an aviation safety plan to be reviewed and iterated until approval, in accordance with ARM-related UAS and TBS operational requirements and approval document (https://www.arm.gov/publications/programdocs/doe-sc-arm-19-022.pdf)
- 5. **PI Data Plan** A data plan is required for any campaign involving guest instrumentation. Complexity depends upon type and volume of data involved. A data plan should include the following:
 - a) Anticipated data set name, description, associated instrument, and point of contact
 - b) Date ranges in which you expect the instrument to be operating
 - c) Anticipated overall data size, including supplementary files, if applicable
 - d) Data archival location, such as an external site, or ARM Data Center
 - e) Data submission type (continuously, one-time) and submission date(s)
 - f) Data formatting guideline.

- Data Submission Final quality-assured data along with metadata for all non-ARM instruments are required to be released to the ARM Data Center within six months after completion of the field campaign.
- 7. **Final Report** A final report of the campaign outcome is required to be submitted to the ARM field campaign administrator within six months after completion of the field campaign.

3.2 ARM Planning Activities and Responsibilities

ARM activities are internally tracked in a workflow that includes standardized processes for collecting critical information, such as the campaign dates, instrumentation needed, documentation, etc.

- 1. **Planning** Upon DOE approval of a field campaign, formative planning and execution documents are developed as needed to ensure that all preparations are made for a successful campaign. The observatory manager is responsible for engagement and coordination with the lead scientist, host sites, and ARM infrastructure.
 - Depending on campaign complexity, there may be multiple planning documents, such as for a mobile or fixed site as well as aircraft-related planning documents.
- 2. **ARM Data Management Plans** Data management plans document the collection and processing of data associated with a field campaign and associated technical elements, such as the establishment of communications with a remote site.
- 3. **Instruments and Products Spreadsheet** Prepared by the designated points of contact as needed, the spreadsheet includes a list of ARM instruments, guest instruments (ARM and collaborative), and value-added products, as well as a summary of the datastreams expected by the ARM Data Center.

3.3 Data Responsibilities

Data acquired must be of sufficient quality to be useful and must be documented such that users will be able to clearly understand their meaning, organization, and quality.

Final quality-assured data sets will be retained in the ARM Data Center and will be accessible from there. Once submitted in final form, data sets will be freely accessible to the general scientific community. The only exception to "free-and-open" access would be a specific circumstance in which ARM purchased a limited distribution data set for the specific use of science team members.

Preliminary data may be shared among field campaign participants during and shortly following the campaign. To facilitate sharing, a restricted access capability will be established by the ARM Data Center for campaigns, if requested by the PI. Access will be limited to participants and data managers. Data usage will be governed by the <u>ARM data guidelines</u>, if appropriate.

3.3.1 General Guidelines for Field Campaign Data

ARM-sponsored data will be released in the following general spirit of the basic tenets of a user facility:

• "Free-and-open" sharing of data

- Immediate processing and sharing by PIs in the field, if at all possible
- Timely release to collaborating science teams and general scientific community through the ARM data system.

Collaborating programs are encouraged to follow the ARM data protocols of timely release and free-and-open sharing.

All data to be submitted to the ARM data system will be accompanied by full documentation in accordance with the <u>data management plan requirements</u>.

Planning for field campaigns will include specific plans for data reduction, evaluation, and publication.

3.3.2 Data Processing and Handling

There are two classes of field campaign data:

- Routine Data from ARM Measurements Routine ARM data (i.e., collected from fixed, mobile, and aerial facilities) are available to all participants on a free-and-open basis as they become available and are publishable upon receipt with acknowledgment of ARM as the source. These data are accessible through the ARM Data Center using the Data Discovery browser (https://adc.arm.gov/discovery/).
- Guest Instrument Data Final data from a PI must be quality assured, documented, and released to the ARM Data Center as soon as possible after collection, but no later than six months from the date of completion of the field campaign.

When final data are released to the ARM Data Center, the data are considered publishable. Users are cautioned to confirm the data version with the responsible PI prior to publication.

If requested, the ARM Data Center will provide registered participants with early (or preliminary) access to acquired data for the purpose of assessing data quality only.

The ARM Data Center will track data versions and ensure that only the latest data versions are provided to data recipients, unless earlier versions are specifically requested. Participants may release their own preliminary data to whomever they wish; however, preliminary data of other PIs will be shared only with consent from the originator of the data. All final data sets acquired during a field campaign will be made available for dissemination to users through the ARM Data Center and the ARM website.

3.3.3 Data Submission

If preliminary data exist, they will be submitted to a password-protected area of the ARM Data Center. All final data sets will be submitted to the ARM Data Center. The steps for delivering final data to the ARM Data Center are available at https://www.arm.gov/research/campaigns/submitting-data.

The ARM Data Center will review final data sets for data content and readability, documentation, and visualization of example data. Final data sets must be viewed as standalone data sets and useable by the general scientific community.

3.3.4 Acknowledgments

The ARM User Facility should be acknowledged in publications as the origin of field studies or data used in the research. Following are guidelines for proper acknowledgments.

Publications using ARM data or facilities are asked to acknowledge that:

"Data were obtained from the Atmospheric Radiation Measurement (ARM) User Facility, a U.S. Department of Energy Office of Science user facility sponsored by the Office of Biological and Environmental Research."

Authors should also properly acknowledge data provided by PIs or data originating from other cooperating or collaborating programs. In addition, ARM suggests offering co-authorship to an instrument mentor, data translator, or other ARM staff if they contributed substantially to the research or measurement beyond routinely providing data. Information on contacting instrument mentors and data translators about specific datastreams or data products should also be included.

Authors are encouraged to use digital object identifiers, or DOIs, to reference data in publications. See the DOI Guidance for Datastreams (https://www.arm.gov/working-with-arm/acknowledging-arm/doi-guidance-for-datastreams) for more information on citing ARM data.

Investigators who receive ARM support (e.g., logistical support for guest instrument deployments or ARM mentor support) should also use the following acknowledgment:

"This research was supported by the Office of Biological and Environmental Research of the U.S. Department of Energy (under grant or contract number—if appropriate) as part of the Atmospheric Radiation Measurement (ARM) User Facility, an Office of Science user facility."

In addition, the ARM Communications Team must be notified of any articles submitted for publication as a result of the field campaign. You may submit your articles to ARM's publication database at https://www.arm.gov/research/publications/submit.

Appendix A

Roles and Responsibilities

ARM Data Center – The ARM Data Center is the gateway for all final campaign data sets being submitted for general release and for long-term retention in the ARM Data Center. The ARM Data Center will ensure that the appropriate standards for data set submission have been met before data are made available to users. The ARM Data Center establishes and maintains an externally accessible, password-protected, preliminary data file area for which access can be limited to participants until the final data are released to the ARM Data Center. The ARM Data Center also is responsible for keeping the online archive of final field campaign data submissions safe and making the data available to end users in a way that tracks individual requests.

ARM Director – The ARM director has the overall responsibility to ensure, by working with the observatory manager, that all field campaign activities are fully coordinated; to identify and arrange for all participants; and to ensure that all plans and documents are completed and submitted as appropriate.

Associate Director for Operations – The associate director for operations is responsible for ensuring efficient, effective, and continuous operation of instruments and data systems. The associate director for operations works with observatory managers to ensure that field campaigns are conducted in accordance with applicable DOE and national laboratory safety and security policies.

Field Campaign Administrator – The ARM field campaign administrator is responsible for coordinating the overall field campaign screening process with ARM management and serves as the communication link between the IMB and the PI during the review processes as well as IMB and proposal science reviewers.

Field Campaign Lead Scientist – The field campaign lead scientist, also known as a principal investigator or PI, is responsible for coordinating scientific activities and collaborating with ARM site operations regarding schedules and the use of resources within the scope and identified constraints of the planned activities. The observatory manager has the final decision on safety issues. Finally, the field campaign lead scientist is responsible for the science plan, periodic reports (e.g., potentially through blogs or journals on the field campaign site), a final "findings" report, and submission of data to the ARM Data Center.

Field Campaign Participants – Field campaign participants are responsible for their own scientific efforts. In the field, each participant has the responsibility to either report their activity periodically to the observatory manager and other participants, or make reports to the lead scientist for integration into a

larger report. Each participant is responsible for contributing to the final campaign report and making certain that data are quality assured, documented, and submitted in accordance with ARM procedures.

Infrastructure Management Board – The Infrastructure Management Board (IMB) consists of the technical director, associate director for operations, observatory managers, data services manager, engineering and process manager, and instrument operations manager. The IMB assesses the impacts of all requests for use of ARM and screens science requests for use of the user facility prior to consideration by the ARM Science Board.

Instrument Operations Manager – The instrument operations manager coordinates the ARM instrument mentor activities and monitors instrument developments and operations.

Observatory Managers – Observatory managers are responsible for integrating the support requirements indicated in each of the science plans into a field campaign operations plan and for coordinating site operations. Finally, each observatory manager is responsible for ensuring safe operations and has the final decision authority for scheduling and daily planning where safety is a concern for the ARM observatory they manage.

Science Translators – Science translators are liaisons between the science community and ARM infrastructure staff. Science translators are responsible for developing value-added products (VAPs) that meet the scientific data needs of the community, understanding the scientific objectives of field campaigns, and coordinating with PIs to develop the VAP plan for a specific field campaign. Once an AMF campaign proposal is awarded, a translator single point of contact will be assigned for each mobile facility deployment and will work with the PI to develop the VAP plan prior to each campaign.

Appendix B

Annual ARM Facility Field Campaign Proposal and Implementation Schedule

B.1 Typical Large Campaign Proposal Schedule

The nominal schedule for the large (Level 3 and 4) field campaigns is given below. This schedule may vary somewhat from year to year, so investigators are encouraged to check the ARM website for the most up-to-date schedule.

December – Preproposal call announced for large, comprehensive proposals that require vetting by the ARM Science Board. The time span for preproposals is the current fiscal year plus 2 years (n+2). For example, the proposal call in January 2019 is for proposals taking place in fiscal year 2021. The proposal announcement is sent to the "ARM-all" mailing list and posted in periodicals: that is, *Bulletin of the American Meteorological Society*, American Geophysical Union *Eos Earth & Space Science News*, and on the <u>ARM News Center</u>.

Early April – Preproposals are due.

Mid-April – Notifications are sent for full proposals.

Early August – Full proposals are due.

October – Infrastructure costs and logistics analysis are completed.

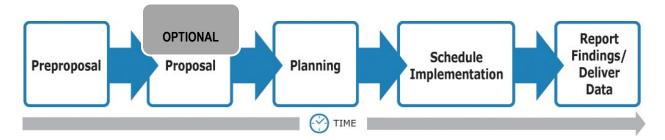
November – Science Board reviews are conducted.

January – Decisions for campaigns at fixed, mobile, and aerial observatories are announced.

B.2 Large Campaign Implementation Schedule

- 1. Science and operations plans are developed.
- 2. Field campaign is executed.
- 3. Six months after end of campaign—all collaborative data submitted to the ARM Data Center and the final campaign report sent to the ARM field campaign administrator.

B.3 Small Field Campaign Process



- 1. Requests (preproposals) for smaller field campaigns are open year-round, limited by cost and potential science impact. Examples of smaller field campaigns include instrument validation or data studies that take place at one of the fixed sites.
- 2. Reviews are conducted by the Infrastructure Management Board (IMB) and relevant site operations staff. DOE adds additional reviewers as required.
- 3. Proposals are reviewed for impacts within 30 days of receipt. Proposal decisions will be made quarterly during January, April, July, and October.
- 4. ARM field campaign administrator sends the decision based on IMB/DOE decision.
- 5. Science plan and/or data plan are developed (if required).
- 6. Field campaign is planned and executed.
- 7. Extension requests may be considered with the submission of an interim report and data submission.
- 8. All collaborative data submitted to the ARM Data Center within six months after end of campaign.
- 9. A final field campaign report is sent to the ARM field campaign administrator by email by six months after end of campaign.

B.4 Tethered Balloon System Request Form

There are two types of tethered balloon system (TBS) requests: requests for a TBS mission (where a "mission" typically represents a two-week deployment of a TBS) and requests to deploy guest instruments on a TBS as part of a previously approved mission. The latter type of request should be submitted by following the small field campaign process with reference to the approved TBS mission. This section describes the process for requesting a new TBS mission.

There will be at least one and, where possible, two calls for TBS missions each year. The nominal schedule for the first proposal cycle of the year is given below. This first call is coordinated with the annual Facilities Integrating Collaborations for User Science (FICUS) call (https://www.emsl.pnnl.gov/proposals/type/ficus-program). The FICUS call provides access to both the ARM TBS and Environmental Molecular Sciences Laboratory (EMSL) aerosol particle sampler along with access to laboratory instruments for aerosol particle analysis. Like ARM, EMSL is a DOE Office of

N Hickmon, April 2025, DOE/SC-ARM-14-032

Science user facility. Requests that propose to make use of the EMSL particle sampler should submit proposal materials through the ARM/EMSL FICUS proposal interface. Requests that do not require the EMSL particle sampler should submit preproposals (equivalent to the "Letters of Intent" in the FICUS process) through the ARM form on the ARM field campaign web page. The timing for both processes is the same.

January – Letters of intent due

February – Invitation of proposals

March - Full proposals due

July - Notice of decision

October – Project begins

If there is sufficient capacity for additional TBS missions in the upcoming fiscal year, a second TBS call will be opened. Proposals for this second call must be submitted through the ARM field campaign web page and will follow the schedule below. Specific dates will vary, so investigators are encouraged to check the ARM website for the most up-to-date schedule.

July - Preproposals due

August – Invitation of proposals

September – Full proposals due

December - Notice of decision

March – Project begins

Appendix C

Request for Proposal Formats

The required elements for full and abbreviated ARM campaign proposals are given below. Page limits for each proposal section are listed, where relevant. Proposals should be in 12-point font with page margins of at least 1 inch on all sides.

C.1 Full Proposal

A full proposal is expected to include the following.

4. **Cover Sheet** (1 page) – Must include proposal title, names and institutions of principal investigator (PI) and co-investigators (Co-Is), date and location of proposed activities, and major ARM resources requested (e.g., first or second AMF, AAF capabilities, tethered balloon systems, or fixed observatory, such as Southern Great Plains or Eastern North Atlantic).

All investigators listed on the cover sheet should have clearly defined roles. PIs are encouraged to limit co-investigators to a reasonable number who are actively involved in the preparation of the field campaign proposal.

ARM staff (e.g., instrument mentors, translators, developers, site operations staff, etc.) participating in their ARM roles should not be listed as co-investigators as ARM staff are expected to support all selected campaigns. They may be listed as co-investigators if they are participating in a non-ARM role with non-ARM (e.g., ASR or other) funding.

2. **Proposal Abstract** (*l page*) – An abstract suitable for publication on the ARM website should be included.

3. Table of Contents

4. **Project Description** (*up to 20 pages*) – The primary section of the proposal. Its purpose is to provide the overall science objectives of the campaign and a detailed description of how ARM instrumentation could be used to address these objectives.

The project description should clearly link the proposed ARM measurements to the science objectives of the campaign. PIs may want to consider inclusion of a science traceability matrix that explicitly traces the science objectives to the required instruments/measurements. The project description should include information such as planned instrument deployment and configuration, scanning strategies, critical instruments, and/or flight plans necessary to understand how the measurements will address the science objectives of the campaign. The project description may include a section on

analysis and/or process modeling that would use ARM observations to support the science goals and objectives of the proposal. The intent of such a section is to illustrate the scientific potential of the proposed observations. It is expected that research described in this section will be supported with external (non-ARM) funding. Proposed sources of external research funding and whether the funding is already secured or when funding decisions are expected should be described in Section 11.

Note: As a DOE Office of Science user facility, ARM generally provides facilities and infrastructure to the scientific community to support scientific research rather than direct funding to PIs for research activities. However, DOE recognizes that a successful AMF deployment requires a significant time commitment by the PI. DOE may consider proposals for a small amount of support for PI or Co-I research activities associated with approved AMF campaign deployments for investigators who do not already have research funding to support their participation in the AMF campaign. The intent of this funding would not be to support all of the science objectives of the campaign described in the Project Description, but to support the PI's ability to participate in pre-campaign scientific planning; provide scientific guidance to ARM for successful campaign operations; and/or perform initial analyses, data set development, modeling, or other research activities to strengthen the value of the AMF campaign data for the scientific community. PIs should contact the DOE ARM program manager directly to discuss potential support.

5. **DOE Mission Relevance** (*1 page*) – A statement of the relevancy of the campaign to the mission of the U.S. Department of Energy (DOE) Office of Biological and Environmental Research Earth and Environmental Systems Sciences Division (EESSD).

DOE EESSD Strategic Plan: https://ess.science.energy.gov/eessd-strategic-plan/

ARM Decadal Vision: https://www.arm.gov/publications/programdocs/doe-sc-arm-20-014.pdf.

6. **ARM Resources Required** (*5 pages maximum*) – The full proposal should describe all the ARM observatories needed to complete the campaign.

Include resources (i.e., facilities, instrumentation, logistical support, guest instrument support, soundings, travel support, and data products) being requested from ARM. Please note that ARM does not purchase equipment in support of individual field campaigns, nor does ARM upgrade infrastructure or instrumentation other than its own.

This section should also include:

- a. Prioritization of instrument requests (e.g., critical, important, nice to have).
- b. Prioritization of value-added products (VAPs) requested.
- c. Proposed guest instrument deployments and logistical support needed.
- d. Any special instrument configuration requirements (e.g., clusters, ancillary sites, or groupings).
- e. Proposed special instrument operations (e.g., radar scan strategies).
- f. For AAF platforms, potential payload with prioritization, proposed flight plans, and number of flight hours requested.
- 7. **AMF Siting Information** (*1 page*) Provide as much information as possible regarding the proposed location of the AMF observatory, including both main and supplemental sites (if requested).

Identifying specific potential sites in the proposal is valuable for the ARM logistical review. If specific sites have not been identified, then characteristics of desired sites should be clearly discussed. Useful information to provide includes:

- a. Location specific information (e.g., host institution versus private landowner)
- b. Known physical boundaries (i.e., footprint) of the site, including any environmental concerns (e.g., wetlands)
- c. Power/communications currently available at the proposed site
- d. Description of the PI/co-investigator relationship with the owner of the property; letters of support can be included in the 'Other' section, if applicable
- e. Desired distance/direction of supplemental site from main site.
- 8. **Tethered Balloon Resources Requested as part of an AMF proposal** (*1 page*) A tethered balloon system (TBS) may be proposed as part of an ARM Mobile Facility request. Scientists proposing a TBS mission as part of an AMF proposal should provide details regarding payload, flight profile, and other TBS mission requirements as described on the TBS guidelines web page (https://www.arm.gov/guidance/campaign-guidelines/tbs).
- 9. **Collaborative Resources** (2 pages maximum) Include collaborative resources (e.g., facilities, aircraft, instrumentation, and funding) being provided by other institutions. Letters of support from institutions/organizations providing collaborative resources to the deployment may be included as appendices.
- 10. **Data Management Plan** (*1 page*) This is requested as part of the full campaign proposal and should clearly indicate what data products from PI/guest instrument deployments will be submitted to the ARM Data Center.

For collaborative resources, indicate the collaborating agency's data policy and how data will be shared with the ARM community.

Note that routine ARM data are available to all participants from the ARM Data Center on a free-and-open basis as they become available while data and documentation from PI/guest instrument deployments must be submitted to the ARM Data Center no later than six months after the end of the campaign.

- 11. **Roles of Co-Investigators** (*1 page*) Clearly identify the role of each co-investigator.
- 12. **Research Funding** (0.5 page) Indicate proposed sources of external research funding and whether the funding is already secured or when funding decisions are expected.
- 13. References Cited
- 14. **Biographies** Brief biographical sketches of the PI (*2-page limit*) and co-investigators (*1 page*). Conflict of interest information for each PI and Co-I should be included (but do not count toward the page limits).

15. **Other (Optional)** – Additional appendices/information may be included; however, *note that reviewers are not required to read appendices*.

C.2 Abbreviated Proposal

1. **Cover Sheet** (*1 page*) – Must include proposal title, names and institutions of PI and co-investigators, and date and location of proposed activities.

All investigators listed on the cover sheet should have clearly defined roles. PIs are encouraged to limit co-investigators to a reasonable number who are actively involved in the preparation of the field campaign proposal.

ARM staff (e.g., instrument mentors, translators, developers, site operations staff) participating in their ARM roles **should not** be listed as co-investigators as ARM staff are expected to support all selected campaigns. They may be listed as co-investigators if they are participating in a non-ARM role with non-ARM (e.g., ASR or other) funding.

- 2. **Proposal Abstract** (*l page*) An abstract suitable for publication on the ARM website should be included.
- 3. Table of Contents
- 4. **Project Description** (6 pages maximum) The primary section of the proposal. Its purpose is to provide the overall science objectives of the campaign and a detailed description of how ARM instrumentation could be used to address these objectives.

The project description should clearly link the proposed ARM measurements to the science objectives of the campaign. It should include information such as planned instrument deployment and configuration, scanning strategies, and critical instruments necessary to understand how the measurements will address the science objectives of the campaign. The project description may include a description of analysis and/or process modeling that would use ARM observations to support the science goals and objectives of the proposal. The intent of such a section is to illustrate the scientific potential of the proposed observations. It is expected that research described in this section will be supported with external (non-ARM) funding. Proposed sources of external research funding, and whether the funding is already secured or when funding decisions are expected should be described in Section 9.

5. **DOE Mission Relevance** (*1 page*) – A statement describing the relevancy of the campaign to the mission of the U.S. Department of Energy (DOE) Office of Biological and Environmental Research Earth and Environmental Systems Sciences Division (EESSD).

DOE EESSD Strategic Plan: https://ess.science.energy.gov/eessd-strategic-plan/

ARM Decadal Vision: https://www.arm.gov/publications/programdocs/doe-sc-arm-20-014.pdf.

6. **ARM Resources Required** (2 pages maximum) – The full proposal should describe all the ARM observatories needed to complete the campaign.

Include resources (i.e., facilities, instrumentation, logistical support, guest instrument support, special instrument scanning strategies, enhanced soundings, tethered balloon flight parameters, data products, etc.) being requested from ARM. Please note that ARM generally does not purchase equipment in support of individual field campaigns or upgrade infrastructure or instrumentation other than its own.

7. **Data Management Plan** (*l page*) – A data management plan is requested as part of the campaign proposal.

Clearly indicate what data products from PI/guest instrument deployments or offsite instrument deployments will be submitted to the ARM Data Center.

For collaborative projects, indicate the collaborating agency's data policy and how data will be shared with the ARM community.

Note that routine ARM data are available to all participants from the ARM Data Center on a free-and-open basis as they become available while data and documentation from PI/guest instrument deployments must be submitted to the ARM Data Center no later than six months after the end of the campaign.

- 8. **Roles of Co-Investigators** (*1 page*) Clearly identify the role of each co-investigator.
- 9. **Research Funding** (*1 page*) Indicate proposed sources of external research funding and whether the funding is already secured or when funding decisions are expected.
- 10. References Cited
- 11. **Biographies** A brief biographical sketch of the PI (*2-page limit*) and co-investigators (*1 page*). Conflict of interest information for each PI and Co-I should be included (but do not count toward the page limits).
- 12. **Other (Optional)** Additional appendices/information may be included; however, *note that reviewers are not required to read appendices*.

Appendix D

Links

Observatory contacts: https://arm.gov/about/leadership-organization Under Operations, select "Atmospheric Observatory Management"

ARM UAS and TBS operational requirements: $\underline{https://www.arm.gov/publications/programdocs/doe-sc-arm-19-022.pdf}$

Appendix E

Guidance for BER-funded Investigators Interested in Conducting Field Research in the Bankhead National Forest (BNF) and/or at ARM-Managed Locations in/around the BNF

The ARM Bankhead National Forest (BNF) observatory consists of two sites in Bankhead National Forest near the U.S. Forest Service (USFS) Black Warrior Work Center, located approximately 1.12 km apart and operated under a U.S. Department of Agriculture (USDA)/USFS special use permit. Three supplemental sites are triangulated approximately 32 km away from the main site, and two additional radar sites are between 37 km and 16 km away. ARM began instrumentation operations at the end of fiscal year 2024 with tower operations beginning in spring of 2025. For more specifics about the site, instrumentation, and timing, please refer to the ARM BNF instrumentation plan.

ARM site locations use standard ARM facility code designators. In combination with the site code of BNF, facility code designations are created to allow efficient location and datastream identification (details below). The BNF site code designation will apply to all ARM activities for this site, centered in and around Bankhead National Forest in northern Alabama.

Datastreams from ARM instrumentation will be available free of charge from the ARM Data Center through ARM's Data Discovery. For more information on accessing ARM data, please visit the Working with ARM Data web page. In addition to ARM data, ARM hosts field campaign activities that vary from requests to augment ARM instrumentation operations (e.g., change a scan strategy, increase frequency of sample), to hosting guest instrumentation or visiting scientists taking samples, to ARM aerial facility campaigns.

All field campaign activities conducted at ARM managed sites require approval through the ARM Field Campaign Request System. Please visit the <u>ARM campaign web page</u> to learn more, review guidelines, and double-check campaign submission timelines.

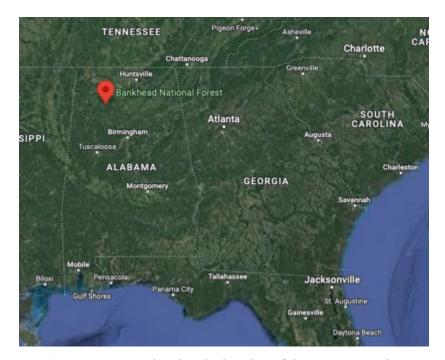


Figure 1. Map showing the location of the ARM BNF site.

Most ARM instrumentation will be deployed in the main instrument field, which is an approximate 300 ft x 300 ft opening in the trees. A 140 ft walk-up-style tower is located 1.12 km west of the main site.

- Main site (BNF M1) Instrument Field: 34.342217, -87.338297
- Tower site (BNF S10): 34.343728, -87.350444



Figure 2. Aerial photo showing ARM BNF instrumentation sites.

Supplemental site locations details include:

- CSAPR radar site (S3) with C-Band Scanning ARM Precipitation Radar 16 km from main site (M1)
- SACR radar site (S4) with <u>KASACR</u> and <u>XSACR</u> 37 km from main site (M1)

- Ka-Band Scanning ARM Cloud Radar
- X-Band Scanning ARM Cloud Radar
- Supplemental sites (S5, S6, and S7) are located at approximately 35 km average distance from the main site (M1).

All field research activities conducted in the Bankhead National Forest require a permit/approval from the USFS. Please follow the flowchart below to determine if your activity should be proposed to ARM for coordination with the USFS. Coordination and additional approval processes require additional time. Due to this, timelines specific to BNF field campaigns are noted below. Campaign start dates are estimated and based on current review schedules and may change based on logistical constraints. Any questions regarding dates should be shared with the <u>ARM Field Campaign Coordinators</u>.

Please note that while ARM will help coordinate USFS permits for BER-funded work conducted within the Bankhead National Forest, ARM will only provide logistical support (i.e., power, internet, site prep, installation/cleaning of instruments, etc.) to activities at the ARM-managed sites.

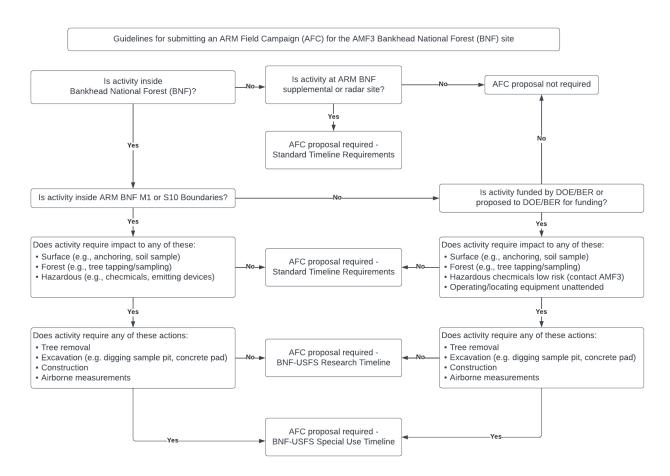


Figure 3. Decision flowchart for ARM field campaign (AFC) submission and timelines.

Other things to note:

Any DOE BER-funded field campaign activities within Bankhead National Forest and any activities at ARM-supported sites should be proposed through the ARM field campaign proposal web page. (Researchers funded by other agencies who are conducting research in the Bankhead National Forest at non-ARM supported sites, but who are interested in coordinating with ARM, are encouraged to contact the ARM BNF facility manager., (Find observatory contacts at https://arm.gov/about/leadership-organization under Operations, select "Atmospheric Observatory Management," under AMF3.)

- ARM BNF management will coordinate USFS reviews, coordinating with the PI as necessary, during
 the review process. Specific points of contact will be provided after submission. Any questions or
 concerns prior to submission can be shared through using 'Contact Us' in the upper right corner of
 https://www.arm.gov.
- Timelines for approvals depend on the details of the research activities and range from approximately 4 to 19 months. Unforeseen circumstances beyond ARM's control may lengthen approval time (e.g., wildfire response).
 - ARM Field Campaign Standard Timeline Requirements:
 - Low-cost/impact activities (level 1): Submission should be at least 4 months prior to expected
 activity start date. This accounts for 2 months for ARM consideration prior to scheduling on
 next available quarterly review (Jan, Apr, Jul, Oct) and 1 month between approval and start
 of activity.
 - Mid-cost/impact activities (level 2/3 abbreviated proposal required): Submission should be at least 5 months before quarterly review and a minimum of 2 months before activity (longer if long lead time activities required).
 - High-cost/impact activities (level 4 full proposal required): Submission should be at least 7 months before quarterly review and a minimum of 3 months before activity (longer if long lead time activities required).

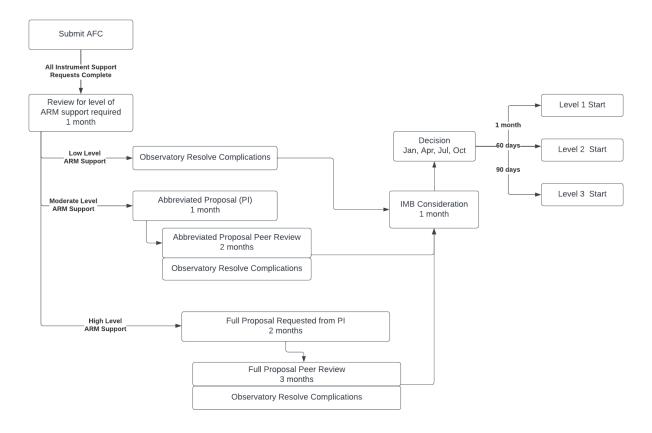


Figure 4. AFC standard timeline workflow.

- BNF-USFS Research Timeline for campaigns not at ARM sites
 For activities that are not at the ARM-managed sites, ARM will not provide logistical support,
 beyond helping to coordinate the research permit/approval process.
 - Submission should be at least 7 months prior to expected start date. USFS research permitting time is included in this timeline.
 - ARM BNF management and staff will coordinate with the PI to include activity specifics in a
 combined activity research permit communication to USFS. USFS will determine if these
 activities will be reviewed as a whole or singularly.
 - Types of activities that fall into this category include:
 - Non-invasive samples outside of ARM sites but within the forest
 - Tree tapping/coring
 - O Harvesting/removing any sample from forest
 - Non-eye-safe laser application.
- BNF-USFS Special Use Timeline for campaigns not at ARM sites
 For activities that are not at the ARM-managed sites, ARM will not provide logistical support,
 beyond helping to coordinate the research permit/approval process.

N Hickmon, April 2025, DOE/SC-ARM-14-032

- Submission should be at least 24 months prior to expected start date. USFS special use permitting time is included in this timeline.
- ARM BNF management and staff will coordinate with the PI to include activity specifics in a combined activity special use permit communication to USFS. USFS will determine if these activities will be reviewed as a whole or singularly.
- Activities included in this category are:
 - Aerial activities
 - Tree removal
 - o Excavation (e.g., digging for sampling or instrument pads)
 - Construction.



www.arm.gov

